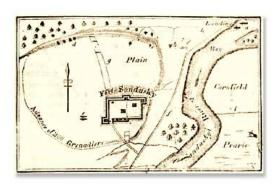


# Around the Bend

Spring 2003 Volume 21 Number 1

# 2003 OHCRA EVENT SCHEDULE

January 12	Planning Meeting, 11:00 a.m., Fountain Square, Bldg. "E", Columbus, OH
March 9	Planning Meeting, 11:00 a.m., Fountain Square, Bldg. "E", Columbus, OH
April 19/20	Clear Creek - Jock Klinger
April 27	AOCA Final Planning Meet 11:00 a.m., Fountain Square, Bldg. "E", Columbus, OH
May 17/18	State Wide Trip Begins
May 24-26	State Wide Trip Continues
May 31-June 1	State Wide Trip Continues
June 7-15	State Wide Trip Concludes
July 19/20	Summer Outing - Jock Klinger
August 23/24	Little Miami - Ted Spradlin
September 13/14	Raccoon Creek Dave Caplinger/Jock Klinger
October 11/12	Mad River - Dave Caplinger
November 9	Planning Meeting, 11:00 a.m., Fountain Square, Bldg. "E", Columbus



Fort Sandusky

# All Ohio Canoe Adventure Set To Begin

Now, after a couple of years of planning, the Ohio Historical Canoe Route Society is set to walk in the foot steps of Ohio's forefathers and recreate the event that saw it's founding. Recreating this trip has been no easy task. The members involved in the planning have put in long hours scouting rivers, securing campsites, obtaining permits, planning events and working out logistics. They are to be commended. It had to be a labor of love.

#### AROUND THE BEND

is published quarterly by the

# OHIO HISTORICAL CANOE ROUTE ASSOCIATION,

914 June Street, Fremont, Ohio 43420

Send all articles and news items to the Editor: 31000 Eddy Rd., Willoughby Hills, OH 44094 Email: OHCRAEDITOR@hotmail.com

#### **Advertising Rates:**

1/8 page - \$5 (business card size)

1/4 page - \$10 1/2 page - \$20

# Member Ads are Free

Send or e-mail copy, articles or letters to the Editor

6/4 SUMMER 9/4 FALL 12/4 WINTER

\*\*\*\*\*\*\*\*\*\*\*\*

## 2003 OFFICERS

PRESIDENT: JOCK KLINGER

29340 STAGE COACH RD. LOGAN, OH 43138 (740) 385-4346

PRESIDENT ELECT: DAVE PETRIK

2992 SUGAR TREE RD. BETHEL, OH 45106 (513) 734-3009

SECRETARY: JUSTINE FEINSTEIN

235 TARKILN RD. LANCASTER, OH 43130 (740) 681-1603

TREASURER: PAUL WOOD

914 JUNE STREET FREMONT, OH 43420 (419) 332-6970

ASST. TREASURER: DAVE PETRIK

2992 SUGAR TREE RD. BETHEL, OH 45106 (513) 734-3009

\*\*\*\*\*\*\*\*\*\*\*\*\*\*

# For further information on boating in Ohio, contact:

Ohio Department of Natural Resources Division of Watercraft Fountain Square C-2 Columbus, OH 43224 (614) 265-6480

Ohio, The Heart Of It All Where History Is Only A Paddle Stroke Away. Join the Ohio Historical Canoe Route Association and journey through history on Ohio's waterways.

#### **Membership Dues**

Be sure to check the date on your mailing label to see if you are current on your dues. We have been purging the membership list of anyone 2 years out on his or her dues.





# ALL OHIO CANOE ADVENTURE (AOCA)

## **TRIP SUMMARY:**

NOTE: ADJUSTMENTS TO THIS SCHEDULE MAY OCCUR WITHOUT NOTICE AND ARE AT THE DISCRETION OF OHCRA!!!

## Dates:

- We will begin our weekend trips on May 17, 2003 and plan to canoe from Lake Erie to Columbus, Ohio on the weekends of May 17/18, May 24/25/26, May 31 and June 1.
- On June 7, we will begin in Columbus, Ohio and canoe for a continuous week to Portsmouth, Ohio, arriving June 14.
- After accounting for the miles skipped, an estimated 258 miles will be paddled.

#### Costs:

- Each AOCA participant will be charged \$8 unless a current member of OHCRA. If their dues are up to date, there will be no charge.
- Miscellaneous costs associated with the trip will be at the expense of the participant [i.e. getting to/from, shuttle gas, camping fees, food, and side trip cost (i.e. attend Tecumseh, tour museums, etc.)].
- A deer hide, with trip map art, has been obtained for use in ceremonies and for commemorating the trip. There would be expected to be a fee (to OHCRA) for preparation of this hide. All active participants will sign the hide. Running the "Gauntlet" may required.
- There is a \$30 fee for application to paddle through Columbus (OHCRA fee).

#### Shuttles:

- Shuttles for the weekend trips will be as needed, same as normal OHCRA trips.
- Al shuttles will be at 0900 (9:00 AM), unless otherwise noted.
- For the weeklong trip, tentative plans are to make one shuttle at the beginning to take all vehicles to Chillicothe. When we reach Chillicothe, we will make another shuttle to take vehicles to Portsmouth.
- It is possible that someone along will need to shuttle more often. This will have to be worked out on a case-by-case basis.
- All shuttles are expected to be a group effort.

#### Safety:

- It was agreed that there would be a Lead and a Sweep canoe. Each will have some means of communication with each other. We should have a cell phone available during the entire trip, for emergency purposes, also.
  - If water or other conditions create any concern for safety, the concern will be appropriately addressed as a group. No single person will make decisions on safety. No one will be expected to proceed if they have a safety concern. Alternate arrangements, as needed, will be made.

#### Waivers:

- Every participant <u>will sign</u> an OHCRA "waiver" before they participate. Only one will be needed for the entire trip, regardless of how many days you paddle.
- This waiver will be *in addition* to any waiver on file.

## Ceremonies:

- At this time, ceremonies are scheduled, being planned, or being considered as follows:
  - At lunch on river the first day.
  - o At take-out on the first day with the Mayor of Fremont.
  - o In Columbus, at the Bicentennial Park, on the Scioto River, downtown.
  - In Portsmouth upon arrival.
  - o Others as agreed to by dignitaries and OHCRA.

# TRIP SUMMARY (continued):



# Voyager Canoes:

• The large Voyager canoes will be used for the 1<sup>st</sup> day of the trip on the Sandusky, and if there is sufficient water, for the weeklong trip from Columbus to Portsmouth. If there is a ceremony in Columbus at the beginning of the week trip, the Voyagers will be used. Consideration is also being given to using them for the O'Shaughnessy & Griggs Reservoirs. We plan on no more than six people with gear for each of two available Voyager canoes.

# OHCRA 2003 AOCA TRIP SCHEDULE



#### First Weekend (May 17/18):

- <u>Camping:</u> We will be camping Friday & Saturday at the **Broken Paddle Canoe Livery** on the Sandusky River in Fremont (same location as Paul Wood's trips) <u>\$4 fee/night</u>. This is at mile ~16.5 on river left. There is a campground next door, but we are camping at the Livery.
- <u>Day 1 (May 17) (~13 mi)</u> Shuttle to our put in at **Wightman's Grove** (mile ~1, river right) and paddle to mile 9.25, where we will have lunch and there will be a speaker (river left). After lunch, we will paddle to Newton Bridge (mile 12.75, river left) where there will be a ceremony. We will go back down stream to **Brady's Island** for our take-out (mile ~12, river right). <u>The</u> whole section for this day is upstream but it is all flat water.
- <u>Day 2 (May 18) (~13 mi)</u> Shuttle to our put-in at **Fort Seneca** (Township Road #143 or SR 53) (mile ~29.5, river right) and paddle downstream to the take out at our campsite at the Canoe Livery (mile ~16.5, river left).






#### Second WEEKEND (May 24/25/26):

- <u>Camping:</u> No camping has been planned for Friday night. Other camping is as identified.
- <u>Day 3 (May 24) (~19 mi)</u> We will meet Saturday at the **Upper Sandusky City Park**, for our 0900 (9:00 AM) shuttle, with put-in to follow (mile ~80, river left). We will paddle to near McCutchenville for a primitive campsite along the river (mile ~61, river right) (*no vehicle access, must carry all gear*). There are some minor *hazards along this section* (low head dam, log jam, etc.).
- <u>Day 4 (May 25) (~21 mi)</u> Put-in at our riverside camp and paddle to our take out at mile ~40.25, river left), just before Tiffin. We will shuttle from here to our campsite at the **Issac Walton League** in Tiffin, where we will camp for Sunday night.
- <u>Day 5 (May 26) (~5 mi)</u> Shuttle from our Issac Walton League campsite to our put-in at mile ~34.25, river right, and paddle to our take-out at Fort Seneca, (mile ~29.5, river left).

NOTE! The EPA will be cleaning/dredging the Little Scioto River, during this period in 2003. At this time, OHCRA is planning to skip this section during the AOCA. It is planned to do some portion, or all of the overland portage between and Green Camp.



Treaty Of Greenville






# **Tecumseh**

# Third WEEKEND (May 31 – June 1):

- <u>Camping:</u> No camping identified for Friday night at Green Camp. Other camping will be along the river as identified.
- <u>Day 6 (May 31) (~22 mi)</u> We will meet Saturday in **Green Camp** at City Park (~0.5 mile up stream on Little Scioto, SE corner of town, by bridge), for a 0900 shuttle & then put-in (mile ~178.5). We will then paddle to our campsite in **Bellepoint** on the Scioto River (mile ~156.5, river right, near ODNR Watercraft ramp).
- <u>Day 7 (June 1) (~17 mi)</u> Make our 0900 shuttle and then continue from **Bellepoint** to the **Griggs Reservoir Dam** (mile 140). This will include portage of the O'Shaughnessy Reservoir Dam. Essentially, all of this day is paddling on reservoir water thus; consideration is being given to using the Voyager canoes.





#### WEEK LONG TRIP (June 7 – 15):

- <u>Voyager Canoes:</u> It was decided to use the Voyager canoes for this entire section of the trip, pending sufficient water.
- <u>Shuttle:</u> Vehicles will be shuttled to Chillicothe, for use during our time there, and then they will be taken on to Portsmouth, before we leave Chillicothe.
- <u>Camping:</u> We will camp at the **Scioto River Canoe Livery** near Shadeville, on St RT 665, both Friday & Saturday nights (mile 121, river right).
- <u>Day 8 (June 7) (~10 mi)</u> Saturday is expected to start in downtown Columbus with a ceremony, but nothing has been finalized. If there is a ceremony, we will put in at the boat ramp on the Olentangy River, just up stream from the junction to the Scioto River. We will paddle the Voyager canoes to the Bicentennial Park in downtown Columbus, and hold the ceremony. After the ceremony (or if there is no ceremony) we will shuttle the Voyager canoes to a put-in below the Green Lawn Ave Dam (mile ~130.5, river right) and paddle to the canoe livery (mile ~121, river right).
- <u>Day 9 (June 8) (~ 19 mi)</u> Put-in at the canoe livery and paddle to a riverside campsite near the mouth of Big Darby Creek (mile ~102).
- <u>Day 10 (June 9) (~15 mi):</u> Paddle from Darby Creek campsite to **Kellenbarger Road** campsite (mile ~87.25, river left).
- <u>Day 11 (June 10) (~16 mi):</u> Paddle from Kellenbarger Road to the City Park in Chillicothe (mile ~71.5). There are showers and/or a pool available here, and our vehicles will be here. <u>NOTE:</u> On this evening those interested (at their cost) plan to attend the outdoor drama Tecumseh. Vehicles will be shuttled to Portsmouth before we leave here. In addition, part of this day may be spent touring the history of Chillicothe (Adena museum, Mound City, Etc.), as desired. Some of Day 12 could be used for this, also.
- <u>Day 12 (June 11) (~20 mi):</u> Make vehicle shuttle to **Portsmouth**, if not already done. An option may be available for those interested to take time to tour any history in Chillicothe, before continuing the trip. Otherwise, we will paddle from Chillicothe City Park to a riverside campsite at ~mile 52, river right.

- <u>Day 13 (June 12) (~21 mi):</u> Paddle to riverside campsite near **Jasper**. Current plans are to camp at a level grass area river right, just downstream of the St. Rt. 32 Bridge (mile ~29.75). There is a "park-n-ride" area here. Some services are within walking distances (i.e. gas station, etc.).
- <u>Day 14 (June 13) (~17 mi):</u> Paddle to riverside campsite between Lucasville & Rushtown. Current plans are to camp on a riverside sand bar (mile ~12.5, river left).
- <u>Day 15 (June 14) (~13 mi):</u> We expect to paddle into **Portsmouth** on this day. There may be a ceremony for this arrival. Plans are being made to camp at the **Portsmouth City Park**. The Parks location will require us to paddle about 1 mile upstream on the **Ohio River**. There will be showers, restrooms, etc. services available, which will be welcome for the end of our trip. While in Portsmouth, for those interested, we plan to visit: The Portsmouth flood wall Murals, the original AOCA (1983) stone monument at the marina west of Portsmouth, on the Ohio River (driving, not by canoe), paddle across the Ohio River to touch the Kentucky shore, etc.

## **Specific Trip Contacts:**

Trip Coordinator - Ted Spradlin (513) 742-2459 HM, (513) 382-7999 CELL
Bicentennial contact for OHCRA - Ralph Billow (419) 334-8490
Sandusky River (Day 1-5) - Paul Wood (419) 332-6970 or Paul Kerlin (419) 547-6343
Upper Scioto (above Columbus) (Day 6-7) - Paul Wood (419) 332-6970 or Ted Spradlin (513) 742-2459
Middle Scioto (below Columbus) (Day 8-9) - Brad Buck (614) 476-2840
Lower Scioto (Columbus to Chillicothe) (Day 10-11) - Dave Caplinger (937) 393-2739
Lower Scioto (Chillicothe to Portsmouth) (Day 12-15) - Ted Spradlin (513) 742-2459

All assistance from OHCRA members or others to help plan and organize this trip is appreciated.

NOTE: ADJUSTMENTS TO THIS SCHEDULE MAY OCCUR WITHOUT NOTICE AND ARE AT THE DISCRETION OF OHCRA! CHECK THE WEBSITE FOR UPDATES AND MORE INFO.





NIKKEN PiMag Ionic Filtration Bottle It allows you to filter drinkable water from almost any questionable water source!

## ABUNDANCE & LASTING ENERGY

Here to help

## **Larry Lee Gatterdam**

Nikken Independent Distributor ID: 064 10 6200 **5238 Dee Alva Drive** Phone: **513-737-2410 Fairfield, OH 45014-1543** Fax: 513-**737-5310**E-mail: **alasen@att.net** 

WebPages: http://www.5pillars.com/larryg/ Long Distance Orders/Customer Help: 888-737-2417

#### **OHCRA E-MAIL LIST**

The following is a list of e-mail addresses that club members have made available to us. If your address is wrong, please let me know and I will correct it. If you do not see your address and would like to list it, please let me know. If you would like your address to be removed from the list, please let me know.

Jeff and Linda Arthur - Arthurjeff4@aol.com George Bates - georgeofthejunglesdrum@attbi.com Dennis and Debra Billow - dbillow@winesburg.com Brad and Rachel Buck - bradford.buck@abbott.com David and Helen Caplinger - dvdhlncap@aol.com Herb and Wanda Clark - herbandwanda@bigfoot.com Evan "Butch" Ebersole -

FLINTLOCK40CAL@yahoo.com

Rick and Ann Hammond - ahammond@ameritech.net Jeff and Carolyn Hartley - zider@zoomnet.net

Donald Huhman - dkhuhman@adelphia.net

David Hammerstein and Justine Feinstein -

ifeinstein@greenapple.com

Paul Kerlin - pkerlin@who.rr.com

Jock Klinger - JOCKKLINGER@msn.com

John Lane - lane.30@osu.edu

Troy and Cynthia Leibengood -

tcbleibengood@cros.net

Harold Marsh - hmarsh666@aol.com

Ron Mills - tmrm@adelphia.net

Larry and Sophia Morton - solamo@zoominternet.net

Dave and Allison Petrik - petrik@choice.net

Nell Rapport - nrapport@hotmail.com

David Simmons - nenapapa@zoomnet.net

Ernie and Heather Smith -

Handesmith@worldnet.att.net

Ted Spradlin - canoeted@cinci.rr.com

Andrew Steele - ams@pobox.com

Pricilla Steele - jstelle@bright.net

Harold and Joan Theiss - hjtheiss@juno.com

George and Marilyn Tompkins - tompkins@nacs.net

Carl Weber - cweber3@neo.rr.com

Paul Zatkko - pzatyko@blobalbiz.net



18' Old Town Wooden Canoe with Fiberglass Hull - \$1,200 1.419.626.3872 Tim Balduff

# ·U·S·C·A·

### JOIN US!

The United States Canoe Association supports a Five Star Program of Cruising, Camping, Conservation, Competition, And Camaraderie. Also, receive many discounts, *Canoe News* magazine, and as an Ohioan, become a member of the Ohio Division for free. Ten + USCA members equals one delegate to the USCA Board of Directors to represent YOU.

# USCA Membership Chair Paula Thiel 53 Ross Rd.

Preston, CT 06365 1.860.889.9893

\*List family members and birth dates on separate sheet.

Annual Membership Dues run from January 1 to December 31.